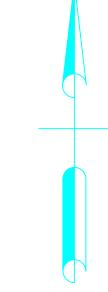
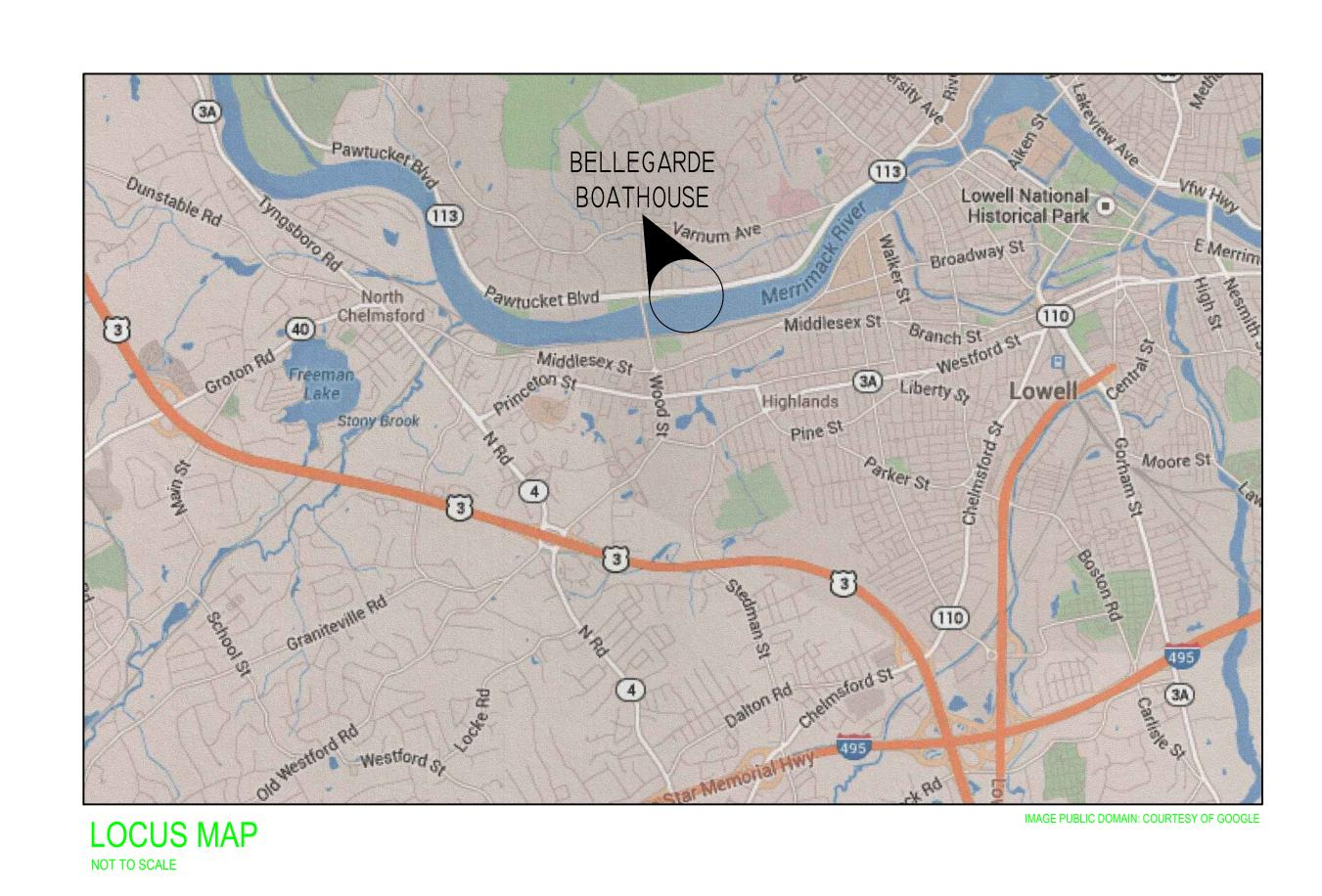
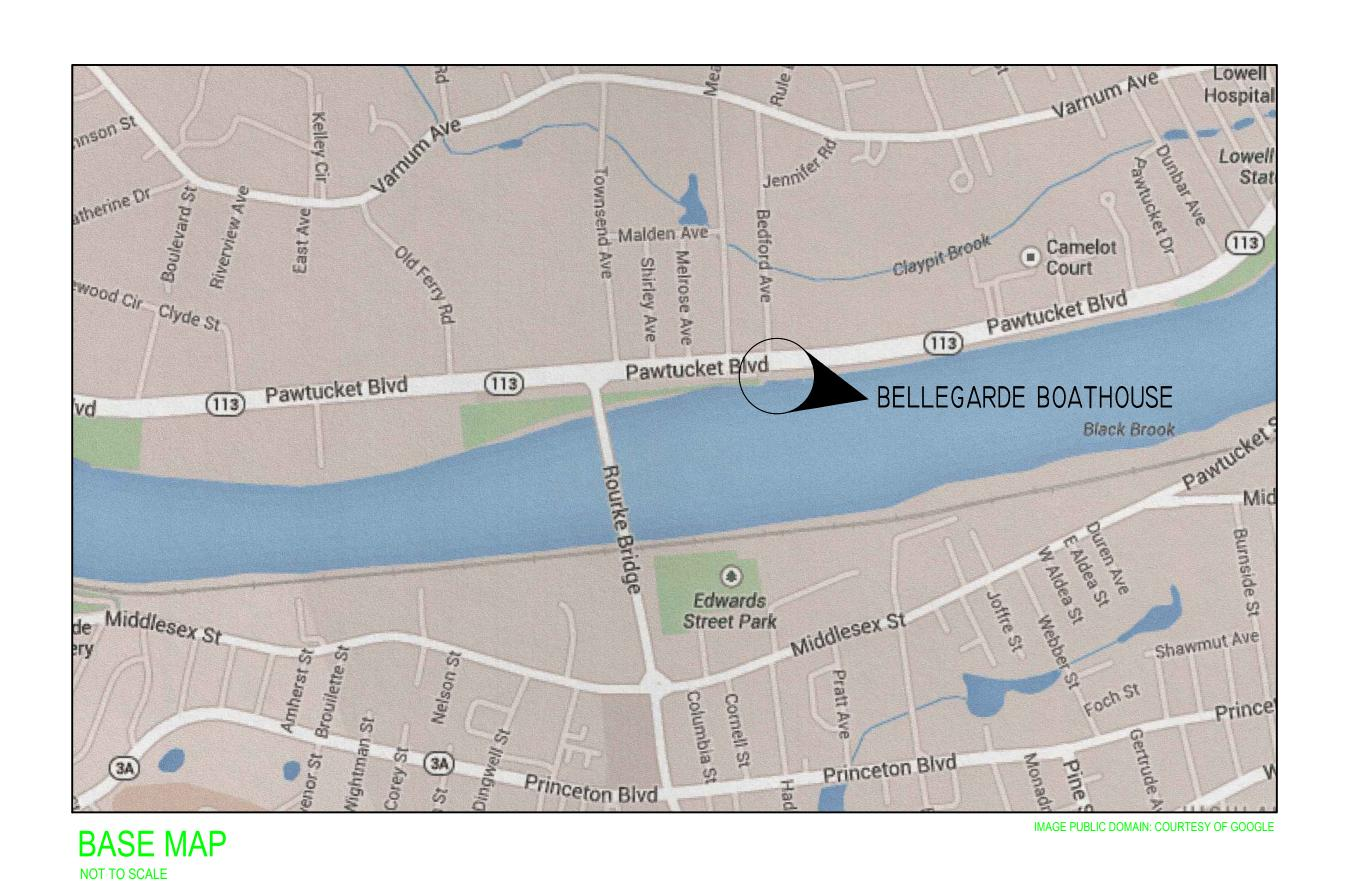
LOWELL NATIONAL HISTORICAL PARK BELLEGARDE BOATHOUSE DOCK FACILITY LOWELL, MASSACHUSETTS FINAL DESIGN SUBMITTAL







DRAWING LIST

L-001 LOCATION PLANS

L-002 EXISTING AND NEW DOCK SITE PLANS

L-003 LAYOUT PLAN AND DETAILS

LOWELL NATIONAL HISTORICAL PARK	NO. REVISION DATE	BELLEGARDE BOAT HOUSE	BOAT HOUSE LOCATION PLANS OF				
NATIONAL PARK SERVICE			UML BELLE		HOUSE		
67 KIRK STREET		300 PAWTUCKET BOULEVARD	LCS NO.:		PMIS NO.:		☐ L-001
LOWELL, MA 01852 TEL. 978.275.1713, FAX. 978.275.1762		LOWELL, MASSACHUSETTS	SCALE: 1" = 25'	DRAWN BY: CP	CHECKED BY:	DATE: 04\18\2014	SHEET 1 OF 3

